SBCSC Electoral District Boundary Realignment

Board of School Trustees Meeting - January 8, 2023

Annexation of Greene Township

- On December 5, 2022, the Board of School Trustees approved the annexation of Greene Township to John Glenn School Corporation.
- The annexation became effective January 1, 2024.
- Pursuant to the annexing resolution (and state law), the Board must adopt a plan determining the manner in which the governing body will be constituted in light of the revised school district boundaries.

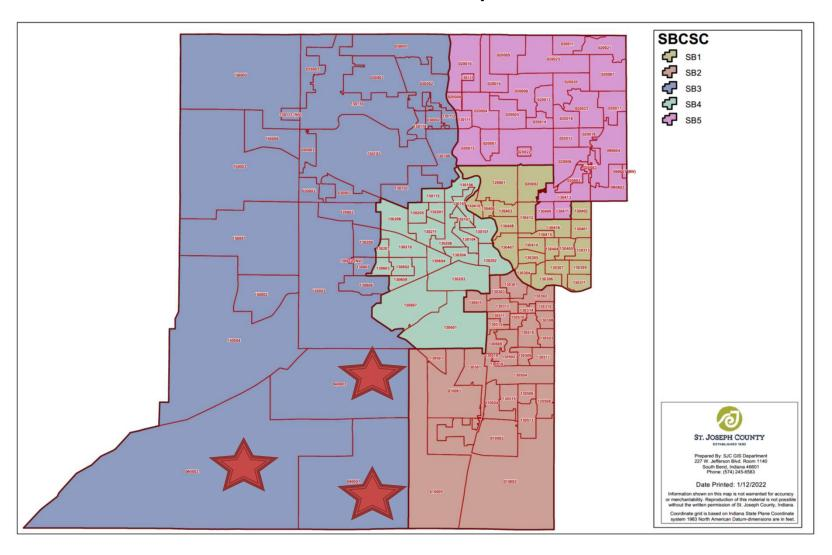
Electoral Districts in Indiana: "As Near as Practicable Equal in Population"

• Indiana Code 20-23-8-8 states that where governing body selection plans include electoral districts, the districts must be as near as practicable equal in population. It also states plans must comply with the US and Indiana constitutions.

SBCSC Requirements

- Indiana Code 20-23-15-7 establishes <u>three</u> requirements for electoral districts in South Bend:
 - They must be drawn based on precinct lines;
 - District lines must not cross precinct lines; and
 - Districts must be, as nearly as practicable, of equal population, with the population of the largest district not to exceed the population of the smallest district by more than five percent (5%).

SBCSC Current Electoral District Boundaries (prior to Greene Annexation)



https://www.sb.school/cms/one.aspx?portalId=68976&pageId=15559407

District 1		Distr	District 2		District 3		District 4		District 5	
Precinct	Pop. Data	Precinct	Pop. Data	Precinct	Pop. Data	Precinct	Pop. Data	Precinct	Pop. Data	
20002	2795	10001	1229	30001	1433	130101	1609	20001	854	
120001	6872	10002	1070	30002	1319	130104	1412	20003	771	
130304	948	10003	1170	30003	1815	130105	1138	20004	1219	
130305	1085	10004	1163	120002	1351	103106	1415	20005	1307	
130306	1199	10005	1528	120003	1636	130107	1061	20006	1394	
130307	1518	130301	1372	130102	1561	130115	1599	20007	1201	
130309	1770	130302	1910	130103	1417	130201	1637	20008	1457	
130311	1505	130303	1004	130108	2144	130202	1518	20009	1472	
130313	1557	130308	957	130110	1494	130203	1592	20010	1053	
130401	930	130310	905	130112	1283	130204	1548	20011	1083	
130402	1744	130312	1269	130113	0	130205	1657	20012	813	
130403	971	130314	903	130114	1275	130206	1570	20013	1248	
130404	694	130501	692	130209	1637	130207	1037	20014	1844	
130405	1188	130502	1145	130605	1060	130208	1493	20015	1456	
130406	511	130503	816	130606	2107	130210	1378	20016	996	
130407	817	130504	1697	130612	26	130211	1479	20017	1168	
130408	1534	130506	744	150001	1551	130601	2177	20018	480	
130410	751	130508	1047	150002	1364	130602	1899	20019	1081	
130412	1835	130509	792	150003	1410	130603	2027	20020	1211	
130414	933	130510	1104	150004	1373	130604	1674	20021	1085	
130415	853	130511	1249	150005	1415	130607	1173	20022	118	
130416	633	130512	891	150006	708	130609	1289	20023	1264	
		130513	1166			130610	0	20025	1165	
		130515	1120					90603	1572	
		130516	1136	40001	858			90604	1975	
		130517	950	40002	964			90607	0	
		130518	22	40003	1087			130111	515	
		130608	1317					130409	612	
		130611	1662					130411	945	
								130413	1935	
Totals	32,643	Totals	32,030	Totals	29,379	Totals	33,382	Totals	33,294	

Current Populations (after removal of Greene Twp)

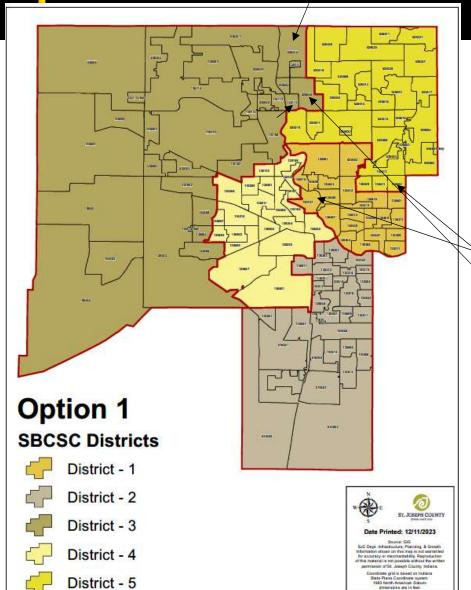
Compliance with 5% Requirement

Based on the data following the disannexation:

SB District	Population
District 1	32,643
District 2	32,030
District 3	29,379 (smallest)
District 4	33,382 (largest)
District 5	33,294
Total	160,728

$$5\%$$
 Range = $29,379-30,847$

- 4 options have been developed to:
 - (1) bring the electoral districts to within the 5% range required by statute, and
 - (2) align the electoral district boundaries with the precinct and school district lines.



No adjustments to District 2

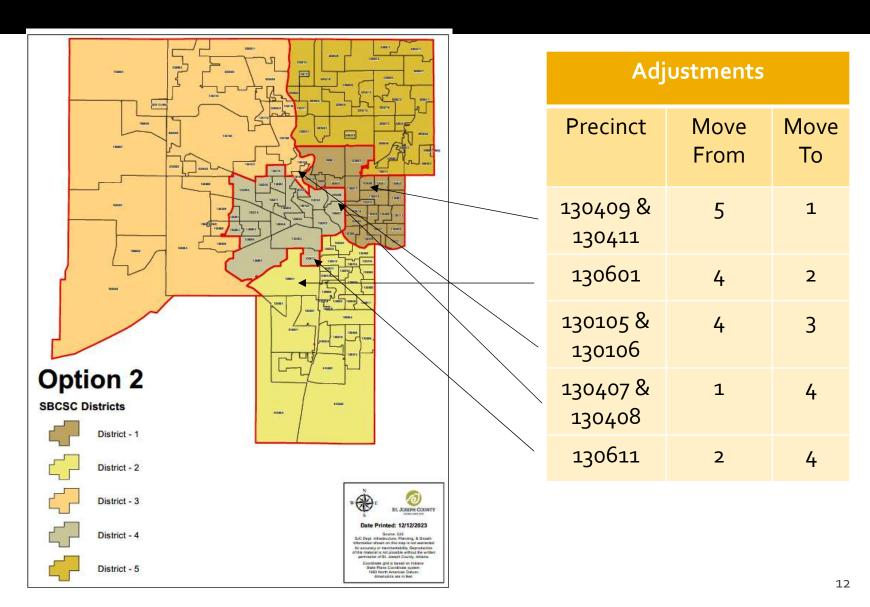
Adjustments								
Precinct	Move From	Move To						
130101	4	1						
130402	1	5						
20004	5	3						
20010	5	3						
130111	5	3						

New Population Numbers									
District 1	32,643	32,508 (largest)							
District 2	32,030	32,030							
District 3	29,379 (smallest)	32,166							
District 4	33,382 (largest)	31,733 (smallest)							
District 5	33,294	32,251							
Total	160,728	160,728							

5% Target Range = 31,733 to 33,320

Range from smallest to largest = 775

Dist	rict 1	Distr	rict 2	Dist	rict 3	Dist	rict 4	Disti	rict 5
Precinct	Pop. Data								
20002	2795	10001	1229	30001	1433	130104	1412	20001	854
120001	6872	10002	1070	30002	1319	130105	1138	20003	771
130304	948	10003	1170	30003	1815	103106	1415	20005	1307
130305	1085	10004	1163	120002	1351	130107	1061	20006	1394
130306	1199	10005	1528	120003	1636	130115	1599	20007	1201
130307	1518	130301	1372	130102	1561	130201	1637	20008	1457
130309	1770	130302	1910	130103	1417	130202	1518	20009	1472
130311	1505	130303	1004	130108	2144	130203	1592	20011	1083
130313	1557	130308	957	130110	1494	130204	1548	20012	813
130401	930	130310	905	130112	1283	130205	1657	20013	1248
130403	971	130312	1269	130113	0	130206	1570	20014	1844
130404	694	130314	903	130114	1275	130207	1037	20015	1456
130405	1188	130501	692	130209	1637	130208	1493	20016	996
130406	511	130502	1145	130605	1060	130210	1378	20017	1168
130407	817	130503	816	130606	2107	130211	1479	20018	480
130408	1534	130504	1697	130612	26	130601	2177	20019	1081
130410	751	130506	744	150001	1551	130602	1899	20020	1211
130412	1835	130508	1047	150002	1364	130603	2027	20021	1085
130414	933	130509	792	150003	1410	130604	1674	20022	118
130415	853	130510	1104	150004	1373	130607	1173	20023	1264
130416	633	130511	1249	150005	1415	130609	1289	20025	1165
130101	1609	130512	891	150006	708	130610	0	90603	1572
		130513	1166	130111	515			90604	1975
		130515	1120	20004	1219			90607	0
		130516	1136	20010	1053			130409	612
		130517	950					130411	945
		130518	22					130413	1935
		130608	1317					130402	1744
		130611	1662						
Totals	32,508	Totals	32,030	Totals	32,166	Totals	31,773	Totals	32,251

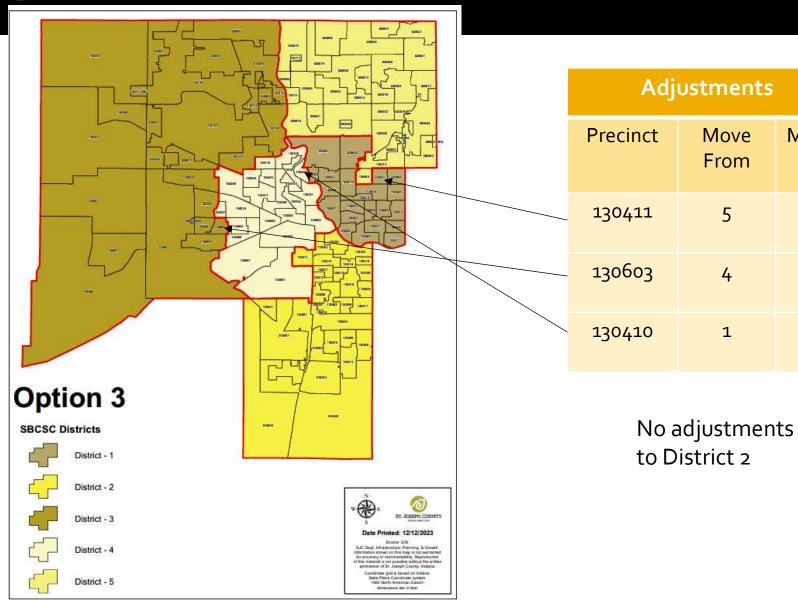


New Population Numbers									
District 1	32,643	31,849							
District 2	32,030	32,545							
District 3	29,379 (smallest)	31,932							
District 4	33,382 (largest)	32,665 (largest)							
District 5	33,294	31,737 (smallest)							
Total	160,728	160,738							

5% Target Range = 31,737 to 33,324

Range from smallest to largest = 928

Disti	rict 1	Distr	rict 2	Dist	rict 3	Disti	rict 4	Disti	rict 5
Precinct	Active Voter								
20002	2795	10001	1229	30001	1433	130101	1609	20001	854
120001	6872	10002	1070	30002	1319	130104	1412	20003	771
130304	948	10003	1170	30003	1815	130107	1061	20004	1219
130305	1085	10004	1163	120002	1351	130115	1599	20005	1307
130306	1199	10005	1528	120003	1636	130201	1637	20006	1394
130307	1518	130301	1372	130102	1561	130202	1518	20007	1201
130309	1770	130302	1910	130103	1417	130203	1592	20008	1457
130311	1505	130303	1004	130108	2144	130204	1548	20009	1472
130313	1557	130308	957	130110	1494	130205	1657	20010	1053
130401	930	130310	905	130112	1283	130206	1570	20011	1083
130402	1744	130312	1269	130113	0	130207	1037	20012	813
130403	971	130314	903	130114	1275	130208	1493	20013	1248
130404	694	130501	692	130209	1637	130210	1378	20014	1844
130405	1188	130502	1145	130605	1060	130211	1479	20015	1456
130406	511	130503	816	130606	2107	130602	1899	20016	996
130410	751	130504	1697	130612	26	130603	2027	20017	1168
130412	1835	130506	744	150001	1551	130604	1674	20018	480
130414	933	130508	1047	150002	1364	130607	1173	20019	1081
130415	853	130509	792	150003	1410	130609	1289	20020	1211
130416	633	130510	1104	150004	1373	130610	0	20021	1085
		130511	1249	150005	1415	130611	1662	20022	118
130409	612	130512	891	150006	708	130407	817	20023	1264
130411	945	130513	1166	130105	1138	130408	1534	20025	1165
		130515	1120	103106	1415			90603	1572
		130516	1136					90604	1975
		130517	950					90607	0
		130518	22					130111	515
		130608	1317					130413	1935
		130601	2177						
Totals	31,849	Totals	32 , 545	Totals	31,932	Totals	32,665	Totals	31,737



Move

To

1

3

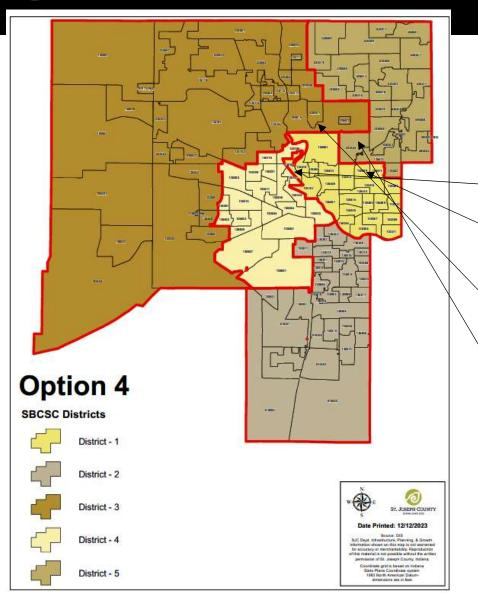
4

New Population Numbers									
District 1	32,643	32,837 (largest)							
District 2	32,030	32,030							
District 3	29,379 (smallest)	31,406 (smallest)							
District 4	33,382 (largest)	32,106							
District 5	33,294	32,349							
Total	160,728	160,728							

5% Target Range = 31,406 to 32,976

Range from smallest to largest = 1,431

Disti	rict 1	Disti	rict 2	Dist	rict 3	District 4		Distr	rict 5
Precinct	Active Voter	Precinct	Active Voter	Precinct	Active Voter	Precinct	Active Voter	Precinct	Active Voter
20002	2795	10001	1229	30001	1433	130101	1609	20001	854
120001	6872	10002	1070	30002	1319	130104	1412	20003	771
130304	948	10003	1170	30003	1815	130105	1138	20004	1219
130305	1085	10004	1163	120002	1351	103106	1415	20005	1307
130306	1199	10005	1528	120003	1636	130107	1061	20006	1394
130307	1518	130301	1372	130102	1561	130115	1599	20007	1201
130309	1770	130302	1910	130103	1417	130201	1637	20008	1457
130311	1505	130303	1004	130108	2144	130202	1518	20009	1472
130313	1557	130308	957	130110	1494	130203	1592	20010	1053
130401	930	130310	905	130112	1283	130204	1548	20011	1083
130402	1744	130312	1269	130113	0	130205	1657	20012	813
130403	971	130314	903	130114	1275	130206	1570	20013	1248
130404	694	130501	692	130209	1637	130207	1037	20014	1844
130405	1188	130502	1145	130605	1060	130208	1493	20015	1456
130406	511	130503	816	130606	2107	130210	1378	20016	996
130407	817	130504	1697	130612	26	130211	1479	20017	1168
130408	1534	130506	744	150001	1551	130601	2177	20018	480
130412	1835	130508	1047	150002	1364	130602	1899	20019	1081
130414	933	130509	792	150003	1410	130604	1674	20020	1211
130415	853	130510	1104	150004	1373	130607	1173	20021	1085
130416	633	130511	1249	150005	1415	130609	1289	20022	118
		130512	891	150006	708	130610	0	20023	1264
130411	945	130513	1166	130603	2027	130410	751	20025	1165
		130515	1120					90603	1572
		130516	1136					90604	1975
		130517	950					90607	0
		130518	22					130111	515
		130608	1317					130409	612
		130611	1662					130413	1935
Totals	32,837	Totals	32,030	Totals	31,406	Totals	32,106	Totals	32,349



Adjustments									
Precinct	Move From	Move To							
130105	4	1							
130409 and 130411	5	1							
20001, 20015 and 20022	5	3							
20002	1	5							

No adjustments to District 2

New Population Numbers									
District 1	32,643	32,543 (largest)							
District 2	32,030	32,030							
District 3	29,379 (smallest)	31,807 (smallest)							
District 4	33,382 (largest)	32,244							
District 5	33,294	33,294							
Total	160,728	160,728							

5% Target Range = 31,807 to 33,397

Range from smallest to largest = 736

Dist	rict 1	Distr	rict 2	Dist	rict 3	Disti	rict 4	Disti	rict 5
Precinct	Active Voter								
120001	6872	10001	1229	30001	1433	130101	1609	20002	2795
130304	948	10002	1070	30002	1319	130104	1412	20003	771
130305	1085	10003	1170	30003	1815	103106	1415	20004	1219
130306	1199	10004	1163	120002	1351	130107	1061	20005	1307
130307	1518	10005	1528	120003	1636	130115	1599	20006	1394
130309	1770	130301	1372	130102	1561	130201	1637	20007	1201
130311	1505	130302	1910	130103	1417	130202	1518	20008	1457
130313	1557	130303	1004	130108	2144	130203	1592	20009	1472
130401	930	130308	957	130110	1494	130204	1548	20010	1053
130402	1744	130310	905	130112	1283	130205	1657	20011	1083
130403	971	130312	1269	130113	0	130206	1570	20012	813
130404	694	130314	903	130114	1275	130207	1037	20013	1248
130405	1188	130501	692	130209	1637	130208	1493	20014	1844
130406	511	130502	1145	130605	1060	130210	1378	20016	996
130407	817	130503	816	130606	2107	130211	1479	20017	1168
130408	1534	130504	1697	130612	26	130601	2177	20018	480
130410	751	130506	744	150001	1551	130602	1899	20019	1081
130412	1835	130508	1047	150002	1364	130603	2027	20020	1211
130414	933	130509	792	150003	1410	130604	1674	20021	1085
130415	853	130510	1104	150004	1373	130607	1173	20023	1264
130416	633	130511	1249	150005	1415	130609	1289	20025	1165
130409	612	130512	891	150006	708	130610	0	90603	1572
130411	945	130513	1166	20001	854			90604	1975
130105	1138	130515	1120	20015	1456			90607	0
		130516	1136	20022	118			130111	515
		130517	950					130413	1935
		130518	22						
		130608	1317						
		130611	1662						
Totals	32,543	Totals	32,030	Totals	31,807	Totals	32,244	Totals	32,104